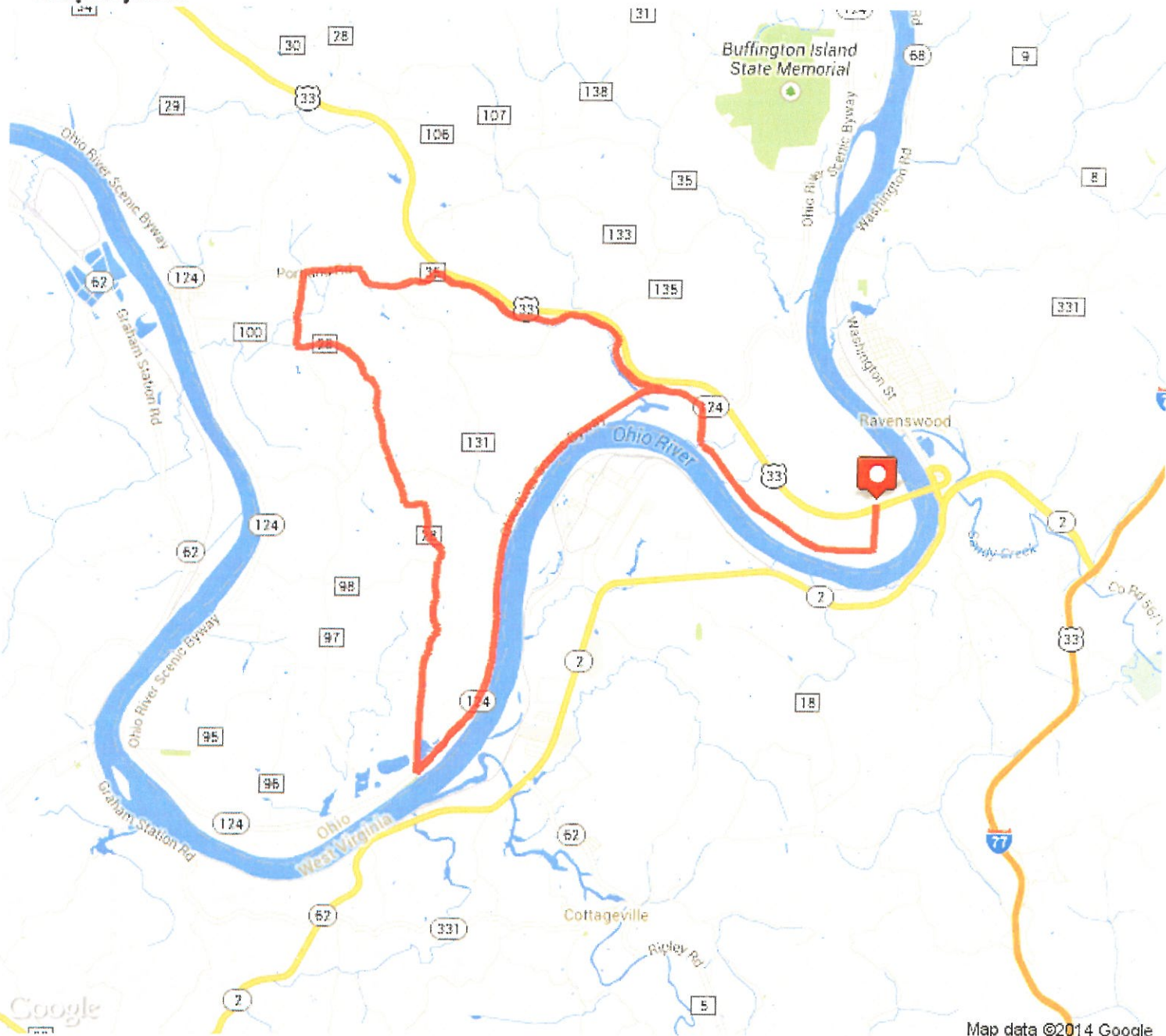


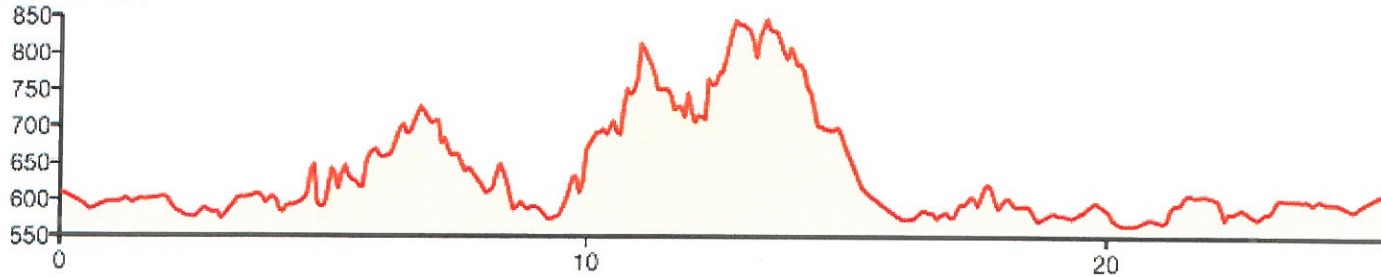


Ravenswood 25 Mile Route
 Distance: 25.34 mi
 Elevation: 848.21 ft (Max: 846.52 ft)

mapmyride




























ELEVATION (ft)



Miles

Copyright (c) 2014 MapMyFitness Inc.

	Head south toward US-33 E	0 mi (+0.06 mi)
	Continue straight onto County Road 338A/Great Bend Rd Destination will be on the right	0.06 mi (+0.49 mi)
	Head west on County Road 338A/Great Bend Rd toward Township Rd 371/Sandy Desert Rd Destination will be on the right	0.54 mi (+2.01 mi)
	Head northwest on County Road 338A/Great Bend Rd toward Ohio 124 E	2.56 mi (+0.88 mi)
	Turn left onto Ohio 124 W Destination will be on the right	3.44 mi (+0.03 mi)
	Head northwest on Ohio 124 W toward Tornado Rd	3.47 mi (+0.44 mi)
	Slight right onto Tornado Rd Destination will be on the right	3.91 mi (+1.06 mi)
	Head northwest on Tornado Rd toward Township Rd 135/Sellers Ridge Rd Destination will be on the right	4.97 mi (+0.77 mi)
	Head west on Tornado Rd	5.75 mi (+1.51 mi)
	Turn right onto Portland Rd	7.26 mi (+0.01 mi)
	Head south on Portland Rd toward Tornado Rd Destination will be on the right	7.26 mi (+1.64 mi)
	Head west on Portland Rd toward Apple Grove-Dorcas Rd	8.91 mi (+0.01 mi)
	Turn left onto Apple Grove-Dorcas Rd	8.92 mi (+0.84 mi)
	Turn left onto Co Rd 28/Apple Grove-Dorcas Rd Destination will be on the left	9.75 mi (+0.15 mi)
	Head east on Co Rd 28/Apple Grove-Dorcas Rd Destination will be on the left	9.91 mi (+1.83 mi)
	Head south on Co Rd 28/Apple Grove-Dorcas Rd toward Waid-Sayre Hill	11.74 mi (+1.56 mi)
	Turn left to stay on Co Rd 28/Apple Grove-Dorcas Rd	13.3 mi (+0.78 mi)
	Head southeast on Co Rd 28/Apple Grove-Dorcas Rd toward E Letart Rd	14.09 mi (+1.72 mi)
	Turn left onto Ohio 124 Destination will be on the right	15.8 mi (+0.09 mi)
	Head northeast on Ohio 124 toward Township Rd 131/Tanners Run Rd Destination will be on the right	15.89 mi (+4.92 mi)
	Head northeast on Ohio 124 toward Tornado Rd	20.82 mi (+1.08 mi)
	Turn right onto County Road 338A/Great Bend Rd	21.9 mi (+0.26 mi)

 Head south on County Road 338A/Great Bend Rd Destination will be on the left	22.15 mi (+1.58 mi)
 Head southeast on County Road 338A/Great Bend Rd toward Township Rd 371/Sandy Desert Rd	23.73 mi (+1.61 mi)
 Destination	25.34 mi (+0 mi)

MapMyRide • <http://mapmyride.com/routes/view/254220559>